Starry Stonewort Management in Minnesota

Timothy Plude

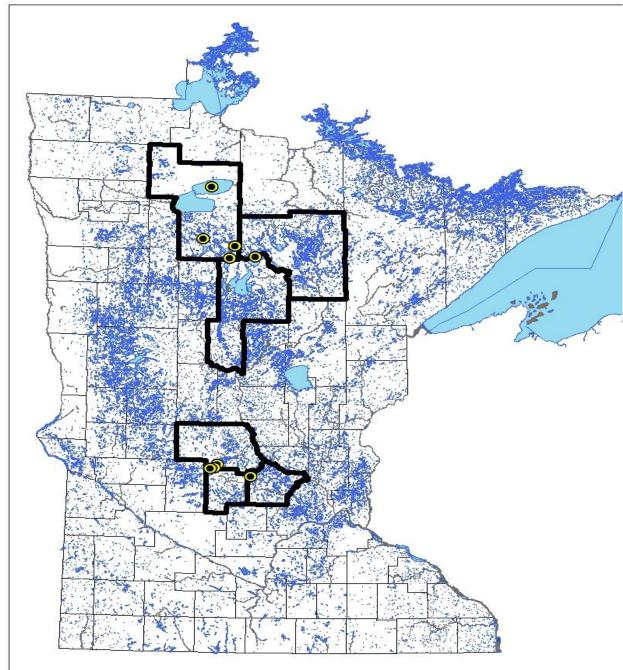
Natural Resources Specialist Senior Division of Ecological & Water Resources Minnesota DNR

1. Phil



Distribution in Minnesota

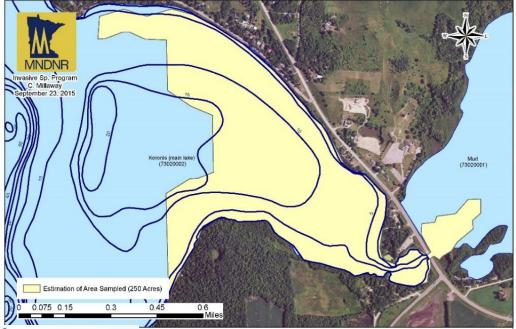
- 2015
 - Koronis
 - Mud
- 2016
 - Turtle
 - Upper Red
 - Cass
 - Winnibigoshish
 - Moose
 - Rice
- DEPARTMENT OF NATURAL RESOURCES
- West Sylvia



Koronis Lake Stearns/Meeker Counties

- 2,968 acres
- 1st MN listing
- Discovered:
 - Aug. 18, 2015
- Known extent:
 - Lake-wide delineation
 - >250 acres
- Actions:
 - Multiple herbicide treatments at access
 - 6.6 acre test plots
 - Harvester
 - Copper
 - Reference sites





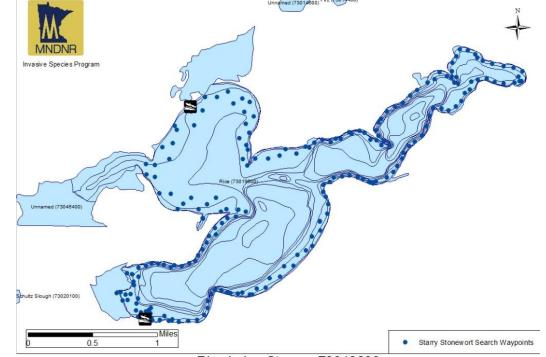
Koronis Lake, Stearns County (DOW 73020000) Mud Lake, Stearns County (DOW 73020001) Sampling for Starry Stonewort (*Nitellopsis obtusa*) Estimation of Area Sampled as of Sept. 23, 2015 (250 Acres)



Rice Lake Stearns County

- 1,509 acres
- Discovered:
 - Aug. 31, 2016
- Known extent:
 - 0.15 acres(360 ft. perimeter)
- Actions:
 - Lake-wide delineation
 - Pre/post treatment monitoring
 - Barrier
 - Suction Dredge
 - Pesticide treatment
 - Copper (granular)/ diquat
 - Cu concentrations



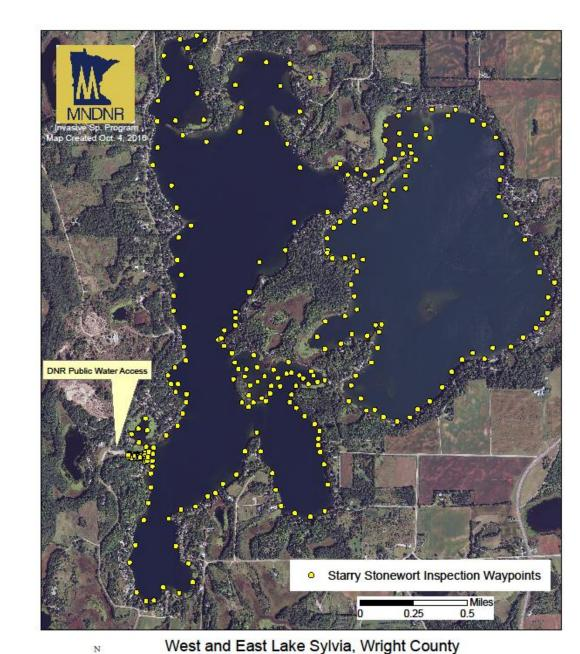


Rice Lake, Stearns 73019600 Starry Stonewort Meander Search August 31 and September 1, 2016



West Sylvia Lake Wright County

- 904 acres
 - East Sylvia: 669 acres
- Discovered:
 - Sept. 26, 2016
- Known extent:
 - 0.07 acres(400 ft. perimeter)
- Actions:
 - Lake-wide delineation
 - Pre/post treatment monitoring
 - Barrier
 - DASH
 - Copper treatment



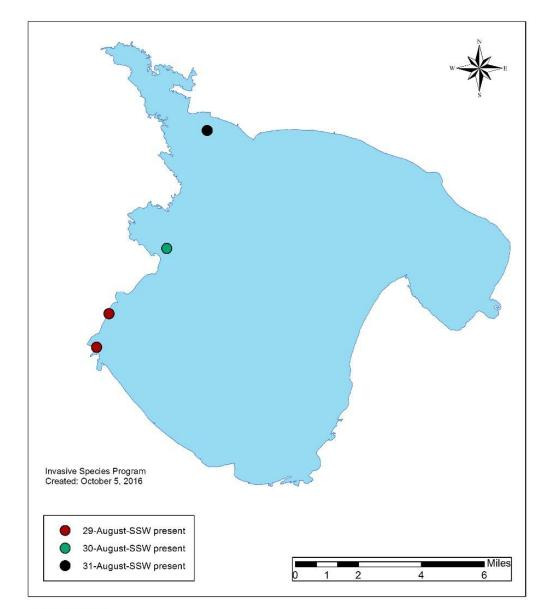
(DOW# 86027900 and 86028900) Starry Stonewort Inspection Waypoints

Inspection Date: September 29, 2016



Winnibigoshish Lake Cass and Itasca Counties

- 56,471 acres
- Discovered:
 - Aug. 29, 2016
- Known extent: - West shore
- Actions:
 - Monitoring population






Lake Winnibigoshish (DOW 11014700) Cass and Itasca Counties Starry Stonewort Found as of Aug. 31, 2016



Turtle Lake Beltrami County

- 1, 606 acres
- Discovered:
 - Aug. 05, 2016
- Known extent:
 - ~0.75 acres
- Actions:
 - Lake-wide Delineation
 - Barrier
 - Suction Dredging
 - Copper treatment
 - TBD-Excavation of near shore missed areas



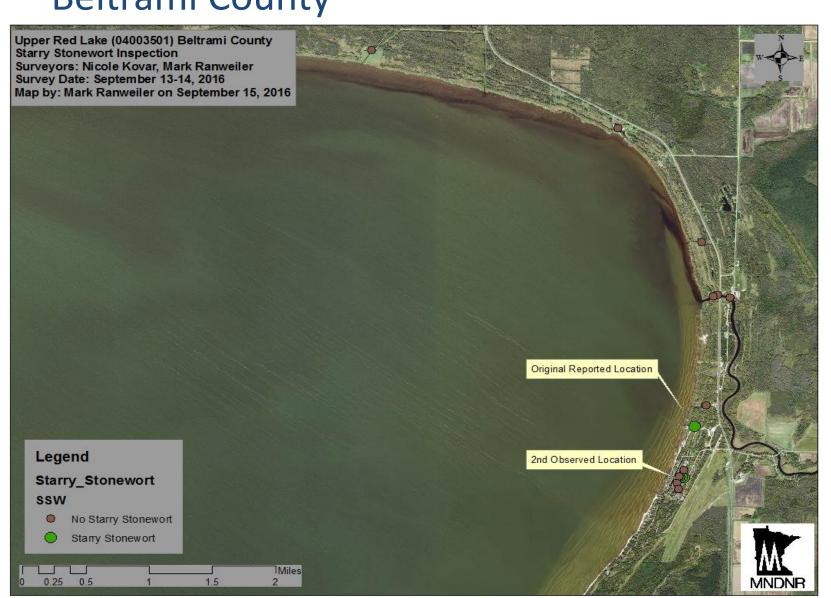


• 119, 294 acres

- Discovered:
 - Aug. 18, 2016
- Known extent:
 - Two Private Harbors
 - 1st Harbor- 0.7acres
 - 2nd Harbor- ~0.03 acres
- Actions:
 - Harbor Searches
 - 1st Harbor treatment:
 - Copper
 - Copper/Flumioxazin
 - 2nd Harbor:



Upper Red Lake Beltrami County



Cass Lake Beltrami County

- 15,958 acres
- Discovered:
 Aug. 22, 2016
- Known extent:
 - 2.0 acres
- Actions:

DEPARTMENT OF

NATURAL RESOURCES

Copper treatment



- 600 acres
- Discovered:
 Aug. 26, 2016
- Known extent:
 - Dense areas found
 - Not localized
- Actions:

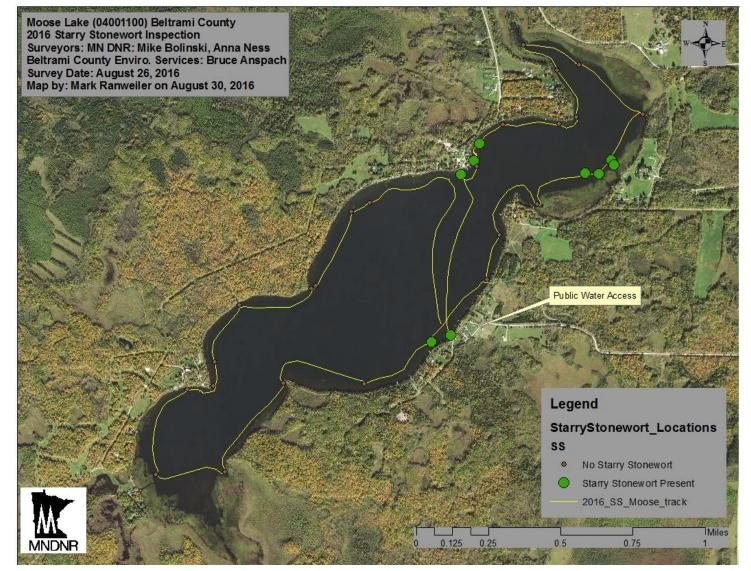
DEPARTMENT OF

NATURAL RESOURCES

 MAISRC research lake

Moose Lake

Beltrami County





2017 Plans

- Following up on Fall 2016 treatments
- Keep diligent about active searches and creating watchful eyes (staff & partners) *Starry Trek- Aug 5*
- <u>Minnesota Aquatic Invasive Species Research Center</u>- will continue to complete field studies and observations (Moose & Koronis will be the main focus)
- Work with partners proposing treatments- with a DNR team review of proposals (pilot projects) & grants available for treatment monitoring



Thanks to my fellow DNR colleagues:

DEPARTMENT OF NATURAL RESOURCES Christine Jurek Nicole Kovar Rich Rezanka Mark Ranweiler